



# Bowen Hills Priority Development Area

Development Charges and Offset Plan



The Department of State Development, Infrastructure, Local Government and Planning improves productivity and quality of life in Queensland by leading economic strategy, industry development, infrastructure and planning, for the benefit of all.

#### Copyright

This publication is protected by the Copyright Act 1968.

#### Licence



This work, except as identified below, is licensed by the Department of State Development under a Creative Commons Attribution-No Derivative Works (CC BY-ND) 4.0 Australia licence. To view a copy of this licence, visit: http://creativecommons.org.au/

#### You are free to copy and communicate this publication, as long as you attribute it as follows:

© State of Queensland, Department of State Development, Infrastructure, Local Government and Planning, July 2022

Third party material that is not licensed under a Creative Commons licence is referenced within this document. All content not licensed under a Creative Commons licence is all rights reserved. Please contact the Department of State Development, Infrastructure, Local Government and Planning / the copyright owner if you wish to use this material.



The Queensland Government is committed to providing accessible services to Queenslanders of all cultural and linguistic backgrounds. If you have difficulty understanding this publication and need a translator, please call the Translating and Interpreting Service (TIS National) on 13 14 50 and ask them to contact the Queensland Department of State Development, Infrastructure, Local Government and Planning on 07 3452 7100

#### **Disclaimer**

While every care has been taken in preparing this publication, to the extent permitted by law, the State of Queensland accepts no responsibility and disclaims all liability (including without limitation, liability in negligence) for all expenses, losses (including direct and indirect loss), damages and costs incurred as a result of decisions or actions taken as a result of any data, information, statement or advice, expressed or implied, contained within. To the best of our knowledge, the content was correct at the time of publishing.

Any references to legislation are not an interpretation of the law. They are to be used as a guide only. The information in this publication is general and does not take into account individual circumstances or situations. Where appropriate, independent legal advice should be sought.

Copies of this publication are available on our website at <a href="https://www.statedevelopment.gld.gov.au">www.statedevelopment.gld.gov.au</a> and further copies are available upon request to:

Economic Development Queensland
Department of State Development, Infrastructure, Local Government and Planning
GPO Box 2202, Brisbane Queensland 4002.

1 William Street Brisbane Qld 4000 (Australia)

Phone: 13 QGOV (13 7468) Email: edg@dsdmip.qld.gov.a

Web: www.statedevelopment.qld.gov.au/economic-development-qld

# **Contents**

1.	Preli	minary	4
	1.1	Economic Development Act	4
	1.2	Bowen Hills Priority Development Area	4
	1.3	Application of the Development Charges and Offset Plan	4
	1.4	Purpose of the DCOP	
2.		elopment Charges	
	2.1	Charge categories	
	2.2	Development Charge Rates for reconfiguring a lot or mat	•
	2.3	Calculating a Development Charge	
	2.4	Calculating an infrastructure charge	
	2.5	Calculating a value uplift charge	
	2.6	Value uplift transitional provisions	
	2.7	Development Charges for interim uses	
	2.8	Credits for Development Charges	
	2.9 2.9.1 A <sub>l</sub>	Reductionspplication of Reductions	
	2.9.2 R	eductions for Development Charges	15
	2.10	Development exempt from Development Charges	16
	2.11	Deferral of Development Charges	16
3.		Payment of Development Chargesstructure Offsets and Refunds	
	3.1	Application for an offset	23
	3.2	Works Contribution – cost estimate	Error! Bookmark not defined.
	3.3	Land Contribution – cost estimate	Error! Bookmark not defined.
	3.4	Provisional Offset claim	Error! Bookmark not defined.
	3.5	Final offset claim	Error! Bookmark not defined.
	3.6	Using an offset	Error! Bookmark not defined.
4.	3.7 Inde	Infrastructure Refundsxation	
	4.1	Indexation of Development Charges, Trunk Infrastructure Infrastructure Offsets	
5.	Trun	k Infrastructure plans	24
	5.1	Schedules of works	24
6.	5.2 Defir	Trunk Infrastructure maps	

# 1. Preliminary

#### 1.1 Economic Development Act

The *Economic Development Act 2012* (the Act)<sup>1</sup> establishes the Minister for Economic Development Queensland (MEDQ) as a corporation sole to exercise the functions and powers of the Act.

The main purpose of the Act<sup>2</sup> is to facilitate economic development, and development for community purposes, in the state. The Act<sup>3</sup> seeks to achieve this by establishing the MEDQ and providing for a streamlined planning and development framework for particular parts of the state declared as priority development areas (PDAs).

The Act<sup>4</sup> provides for the MEDQ to fix charges and other terms for the provision of infrastructure in PDAs.

This document is the Development Charges and Offset Plan (DCOP) made by the MEDQ<sup>5</sup> for the Yeronga PDA.

#### 1.2 Bowen Hills Priority Development Area

The Bowen Hills PDA (the PDA) was declared by regulation on 28 March 2008.

The PDA is approximately 108 hectares bound by Bowen Bridge Road and Enoggera Creek to the west, the Mayne Rail Yards and Breakfast Creek to the north, Water Street and St Pauls Terrace to the south and Breakfast Creek, Cintra Road and Markwell Street to the east. The boundaries of the PDA are shown on map 1.

## 1.3 Application of the Development Charges and Offset Plan

The Bowen Hills PDA DCOP is made by the MEDQ and is applicable to all development on land and water within the boundaries of the PDA. The DCOP became effective on 21 June 2019.

<sup>&</sup>lt;sup>1</sup> See section 8 of the Act.

 $<sup>^{2}</sup>$  See section 3 of the Act.

<sup>&</sup>lt;sup>3</sup> See section 4 of the Act.

<sup>&</sup>lt;sup>4</sup> See section 10 of the Act.

See section 10 of the Act. Bowen Hills PDA DCOP – July 2022

## 1.4 Purpose of the DCOP

The DCOP is a policy document which is intended to provide guidance to the MEDQ on infrastructure matters for a development application and states the following for the PDA:

- i. the Development Charge for the provision of Trunk Infrastructure for the following networks:
  - a. water supply
  - b. sewerage
  - c. stormwater
  - d. transport
  - e. parks and community facilities.
- ii. the Trunk Infrastructure plans and schedules of works, and
- iii. matters relevant to calculating a Credit, offset or refund for the provision of Trunk Infrastructure.

Development Charges will contribute to funding the cost of Trunk Infrastructure which is proposed to service development within the PDA.

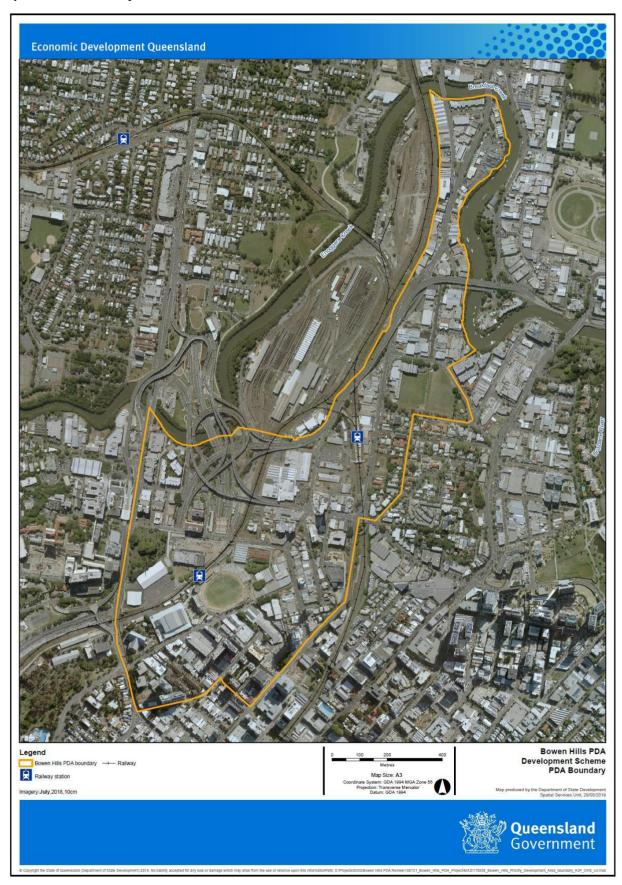
On and from the date the DCOP takes effect the Infrastructure Funding Framework has no application for the Bowen Hills PDA.

<sup>&</sup>lt;sup>1</sup> See section 8 of the Act.

<sup>&</sup>lt;sup>2</sup> See section 3 of the Act.

<sup>&</sup>lt;sup>3</sup> See section 4 of the Act.

Map 1: PDA Boundary



# 2. Development Charges

# 2.1 Charge categories

This DCOP categorises the uses defined in the PDA development scheme stated in column 2, into the charge categories stated in column 1, Table 1.

Where a "use" is not listed in column 2 of Table 1 (including where a "use" is unknown because the PDA development application does not specify a proposed "use" or where a "use" is undefined in the PDA development scheme), the MEDQ will apply the charge rate for another similar charge category listed in Table 1.

Table 1 - Charge categories and uses

Column 1 Charge category	Column 2 Use type under the PDA development scheme
Residential development	
Residential	Caretaker's accommodation, Dual occupancy, Dwelling house, Multiple dwelling, Dwelling unit
Accommodation (long-term)	Community residence, Retirement facility, Rooming accommodation (boarding house, hostel, monastery), Non-resident workforce accommodation, Rural workers' accommodation
Accommodation (short-term)	Hotel (residential component), Short-term accommodation
Non-residential development	
Commercial (bulk goods)	Agricultural supplies store, Bulk landscape supplies, Garden centre, Hardware and trade supplies, Outdoor sales, Showroom
Commercial (retail)	Adult store, Food and drink outlet, Service industry, Service station, Shop, Shopping centre
Commercial (office)	Office, Sales office
Education facility	Childcare centre, Community care centre, Educational establishment
Entertainment	Hotel (non-residential component), Nightclub Entertainment facility, bar
Essential services	Emergency services, Health care services, Residential care facility, Veterinary services
Indoor sport and recreational facility	Indoor sport and recreation
Industry	Low impact industry, Research and technology industry, Warehouse,
Places of assembly	Club, Community use, Function facility, Funeral parlour, Place of worship
Other uses	Air services, Animal keeping, Car wash, Crematorium, Environment facility, any other use not listed in this Table including a use that is unknown or undefined in the PDA development scheme
Minor uses	Home-based business, Landing, Market, Park, Roadside stall, Substation, Telecommunications facility, Temporary use, Utility installation

# 2.2 Development Charge Rates for reconfiguring a lot or material change of use

Development Charges are payable for the following development:

- i. Reconfiguring a lot The Development Charge Rates for reconfiguring a lot are set out in **Error! Reference source not found.**.
- ii. Material change of use The Development Charge Rates for a material change of use are set out in **Error! Reference source not found.** and Table 4.

Table 2 - Development Charge Rates for reconfiguring a lot

Demand unit	Infrastructure Charge	Value Uplift Charge rates		
	rates (\$ per lot created)	(\$ per demand unit of m <sup>2</sup> of uplift GFA)		
Management Lot	0.00	0.00		
Lot other than Management Lot	30,623.11	0.00		

Table 3 - Development Charge Rates for material change of use - Residential

Residential use	Demand unit	Infrastructure Charge rates	Value Uplift Charge rates
		(\$ per demand unit)	(\$ per demand unit of m <sup>2</sup> of uplift GFA)
Residential charge ca	ategory		
Dwelling house	1 or 2 bedroom dwelling	21,873.65	107.26
Dwelling flouse	3 or more bedroom dwelling	30,623.11	107.26
Dual accupancy	1 or 2 bedroom dwelling	21,873.65	107.26
Dual occupancy	3 or more bedroom dwelling	30,623.11	107.26
Caretaker's	1 or 2 bedroom dwelling	21,873.65	107.26
accommodation	3 or more bedroom dwelling	30,623.11	107.26
Multiple dwelling	1 or 2 bedroom dwelling	21,873.65	107.26
widiliple dwelling	3 or more bedroom dwelling	30,623.11	107.26
Dwelling unit	1 or 2 bedroom dwelling	21,873.65	107.26
Dweiling unit	3 or more bedroom dwelling	30,623.11	107.26
Accommodation (sho	ort-term) charge category		
	Suite with 1 or 2 bedrooms	10,936.78	53.63
Hotel (residential component)	Suite with 3 or more bedrooms	15,311.51	53.63
	Bedroom that is not part of a suite	10,936.78	53.63
	Suite with 1 or 2 bedrooms	15,311.51	53.63
Short-term accommodation	Suite with 3 or more bedrooms	10,936.78	53.63
	Bedroom that is not part of a suite	15,311.51	53.63

Accommodation (lor	Accommodation (long-term) charge category						
	Suite with 1 or 2 bedrooms	21,873.65	107.26				
Community residence	Suite with 3 or more bedrooms	30,623.11	107.26				
	Bedroom that is not part of a suite	21,873.65	107.26				
	Suite with 1 or 2 bedrooms	21,873.65	107.26				
Hostel	Suite with 3 or more bedrooms	30,623.11	107.26				
	Bedroom that is not part of a suite	21,873.65	107.26				
	Suite with 1 or 2 bedrooms	21,873.65	107.26				
Retirement facility	Suite with 3 or more bedrooms	30,623.11	107.26				
	Bedroom that is not part of a suite	21,873.65	107.26				
	Suite with 1 or 2 bedrooms	21,873.65	107.26				
Rooming accommodation	Suite with 3 or more bedrooms	30,623.11	107.26				
	Bedroom that is not part of a suite	21,873.65	107.26				

Table 4 – Development Charge Rates for material change of use – Non-residential use

Non-residential use	Infrastructure Charge rates for Trunk Infrastructure networks other than stormwater (\$ per demand unit of m <sup>2</sup> of GFA)	Infrastructure Charge rates for stormwater Trunk Infrastructure network  (\$ per demand unit of m² of impervious area)	Value Uplift Charge rates  (\$ per demand unit of m² of uplift GFA)	
Places of assembly c	harge category			
Function facility	76.59	10.94	160.88	
Club	76.59	10.94	160.88	
Community use	76.59	10.94	160.88	
Funeral parlour	76.59	10.94	160.88	
Place of worship	76.59	10.94	160.88	
Commercial (bulk go	ods) charge category			
Agricultural supplies store	153.13	10.94	160.88	

94     160.88       94     160.88       94     160.88       94     160.88
94 160.88
160.88
94 160.88
·
94 160.88
94 160.88
94 160.88
94 160.88
94 160.88
94 160.88
94 160.88
94 160.88
94 160.88
94 160.88
94 160.88
4 160.88
4 160.88
4 160.88
4 160.88
160.88
9 -
94 _
94 -
94 -
94 -
94 -
94 -

Minor uses charge category							
Uses in the minor uses charge category  The Development Charge Rate is that which is applicable to the category that the MEDQ decides should apply for the use having to the use and the demand placed upon the Trunk Infrastructure networks by the use.							
Other uses charge ca	itegory						
Uses in the other uses charge category	The Development Charge Rate is that which is applicable to the charge category that the MEDQ decides should apply for the use having regard to the use and the demand placed upon the Trunk Infrastructure networks by the use.						

# 2.3 Calculating a Development Charge

A Development Charge is equal to the sum of the infrastructure charge and value uplift charge as applicable to the development, as follows:

DC = IC + VUC

Where:

DC = Development Charge

IC = Infrastructure Charge

VUC = Value Uplift Charge

## 2.4 Calculating an infrastructure charge

An infrastructure charge will be calculated by:

- a) multiplying the proposed development demand by the charge rate in accordance with section 2.2; and then
- b) subtracting from it the applicable Credit calculated in accordance with section 2.4 and any applicable Reduction calculated in accordance with section 5, as follows:

$$IC = (DD \times ICR) - C - R$$

Where:

IC is the infrastructure charge, which cannot be less than zero.

DD is the development demand represented by the demand unit (i.e. a number/quantity of lots, dwellings, GFA or impervious area).

ICR is the applicable infrastructure charge rate.

C is the value of any applicable Credit, represented in dollars.

R is the value of any applicable Reduction, represented in dollars.

#### 2.5 Calculating a value uplift charge

Value uplift charges apply only to development yield exceeding that which would generally be allowable under the Brisbane City Council Brisbane City Plan 2000 (City Plan) in force in March 2008 (as per map 2). Value uplift charges are applied in addition to infrastructure charges and are applied to gross floor area (GFA) above that which is allowable in accordance with map 2.

The value uplift charge is determined using the following process.

 $VUC = (DD \times VUCR) - R$ 

Where:

VUC is the total value uplift charge for the development, which cannot be less than zero.

DD is the development demand represented by the demand unit (i.e. a number/quantity of GFA).

VUCR is the applicable value uplift charge rate.

R is any applicable reduction provided for in section 5.

The method to determine the value uplift charge for a development proposal is as follows:

**Step 1** — Determining the amount of GFA allowable (allowable GFA) by multiplying the Plot Ratio in map 2) by the site area<sup>4</sup> and subtracting any GFA which is existing on the site and will remain on the site when the development is complete.

**Step 2** — Determining the amount of the GFA which value uplift charges are to be applied to (uplift GFA) by taking the allowable GFA away from the total GFA proposed in the development approval

**Step 3** — Determining what percentage of the net GFA is to be allocated to each use type (percentage use) by dividing the GFA proposed for each land use type by the net GFA and multiplying the answer by 100.

**Step 4** — Multiply the percentage for each use (calculated in step 3) by the uplift GFA to determine the GFA for each land use which will be subject to value uplift charges (value uplift GFA).

**Step 5** — Multiplying the value uplift GFA for each land use by the relevant value uplift charge rate. Add the resulting value uplift charges together.

# 2.6 Value uplift transitional provisions

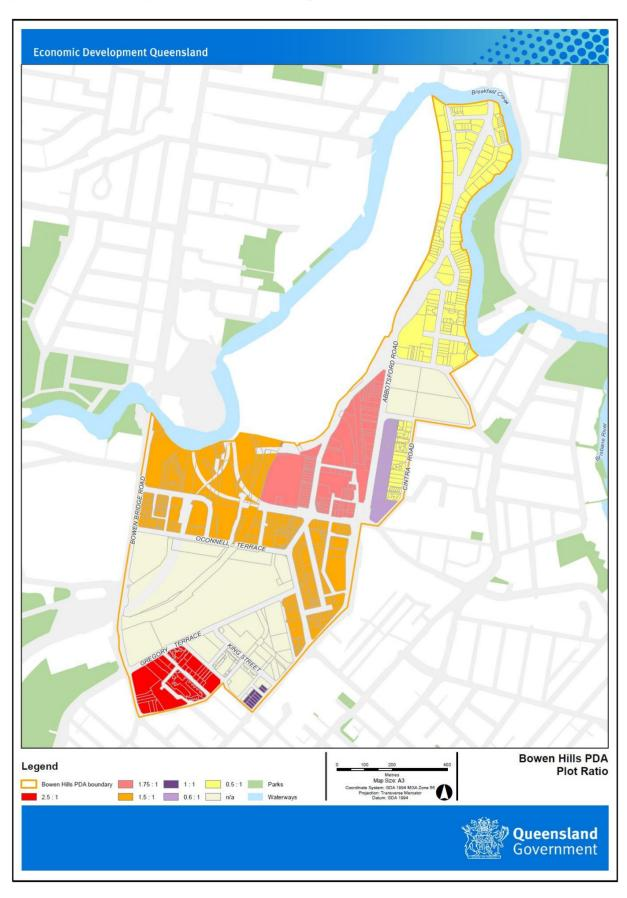
For the purposes of calculating a value uplift charge, a higher plot ratio than that shown in Map 2 may be accepted where a landowner purchased a property in the PDA prior to 28 March 2008 (being the date of declaration of the Bowen Hills PDA). The higher plot ratio may be accepted on the basis of a reasonable expectation that a higher development yield than that shown in Map 2 would have been approved by Brisbane City Council (BCC).

In support of a claim under this section, a landowner is to provide evidence from BCC, prepared prior to 23 March 2008, that a higher development yield was supported or had a likelihood of approval.

Where an applicant provides evidence, which is accepted by the MEDQ, that a higher yield was supported or had a likelihood of approval for their site, the plot ratio allocated to that site by Map 2 will be superseded by a plot ratio which aligns with the accepted higher yield for the site. Consequently, the higher plot ratio will be used to determine allowable GFA in accordance with section 2.2.

Where a building does not take up the full development area of a site, value uplift charges will be calculated according to the development area that the building occupies

Map 2: Bowen Hills PDA plot ratios for determining allowable GFA



# 2.7 Development Charges for interim uses

Where a PDA development approval includes a use, which is deemed to be an 'interim use', Development Charges will be applied in accordance with the following principles:

- i. where the approval is for an interim use that has a duration of less than six years, charges will not be levied
- ii. where the approval is for an interim use that has a duration period of more than six years, charges are applicable in accordance with Tables 3 and 4
- iii. where the approval is an extension of an interim use duration period and the total duration period of the use is more than six years, charges are applicable in accordance with Tables 3 and 4.

## 2.8 Credits for infrastructure charges

A Credit for an infrastructure charge is an amount which is the greater of the following:

- a) the infrastructure charge for each existing lot, calculated using Table 2; or
- b) if the premises are subject to an Existing Lawful Use and is serviced by Trunk Infrastructure, the infrastructure charge for the Existing Lawful Use calculated using Tables 3 and 4, or
- c) if the premises were subject to a Previous Lawful use and is serviced by Trunk Infrastructure, the infrastructure charge for the Previous Lawful Use calculated using Tables 3 and 4.

An applicant seeking a Credit must provide evidence of the Existing Lawful Use, Previous Lawful Use, creation of the lot or payment of charges for accepted development or an interim use.

The sum of the Credits for the infrastructure charges cannot exceed the sum of the infrastructure charges for the approved development.

#### 2.9 Reductions

#### 2.9.1 Application of Reductions

A Reduction may be applied to the calculation of a value uplift charge.

#### 2.9.2 Reductions for Development Charges

A Reduction will be applied to the calculation of a value uplift charge for a three or more bedroom dwelling under the residential charge category and is outlined in Table 5.

Table 5 - Reduction rates

Residential use	Demand unit	Value Uplift Charge Reduction rates  (\$ per demand unit of m² of value
Dwelling house	3 or more bedroom dwelling	<b>uplift GFA)</b> 107.26
Dual occupancy	3 or more bedroom dwelling	107.26
Caretaker's accommodation	3 or more bedroom dwelling	107.26
Multiple dwelling	3 or more bedroom dwelling	107.26
Dwelling unit	3 or more bedroom dwelling	107.26

The Reduction will be calculated by multiplying the proposed development demand by the Reduction rate for each demand unit type, as follows:

 $R = DD \times RR$ 

Where:

R is the value of the applicable Reduction, represented in dollars.

DD is the development demand represented by demand units (i.e. number/quantity of lots, dwellings, GFA or impervious area) apportioned to the relevant use.

RR is the Reduction rate.

#### 2.10 Development exempt from Development Charges

Development Charges do not apply to development undertaken by the State, or another entity representing the State, for the following purposes:

- a) education
- b) emergency services
- c) health care services
- d) social housing.

#### 2.11 Deferral of Development Charges

On application, the MEDQ may defer Development Charges deemed payable for not-for-profit or charitable organisations to assist with the delivery of these facilities within the PDA.

Not-for-profit or charitable organisations eligible for deferred Development Charges are defined as per the *Charities Act 2013* (Cth) and are registered with the Australian Charities and Not-for-profits Commission, unless the applicant can provide proof that the organisation provides a public benefit to the community, which is not limited to members of the organisation. The deferral for not-for-profit or charitable organisations applies to non-residential development only.

Deferrals are limited to 50 percent of the Development Charges payable for a PDA development approval - capped to a maximum of \$40,000 per application.

Not-for-profit or charitable organisations may, at any time after the PDA development approval has been issued, but before the Development Charge becomes payable, apply for a deferral against the Development Charges.

If the MEDQ determines that an organisation meets the eligibility requirements, an infrastructure agreement may be prepared<sup>5</sup> to defer the payment of Development Charges.

If an infrastructure agreement is proposed, it may include clauses which stipulate that the levied Development Charges will become due and payable if:

- i. the development or organisation no longer provides a public benefit
- ii. the development ceases being used by the not-for profit or charitable organisation, or
- iii. the property is transferred or otherwise disposed of.

<sup>&</sup>lt;sup>5</sup> The requirements set out in section 2.2 are not intended to be an exclusive list of requirements. The MEDQ retains ultimate discretion as to the terms and execution of any infrastructure agreement.

# 2.12 Payment of Development Charges

A Development Charge is payable at the following time:

- i. If the Development Charge applies for development that is reconfiguring a lot, prior to the MEDQ approving the plan of subdivision.
- ii. If the Development Charge applies for development that is a material change of use, prior to the earlier of the following:
  - a. endorsement of a building format plan
  - b. the certificate of classification or final inspection certificate being issued for a building or structure, or
  - c. commencement of use.

# 3.Infrastructure Offsets and Refunds

#### 3.1 Application for an offset

This section applies where an applicant:

- i. is required to, in accordance with a PDA development approved, provide a Land Contribution or Works Contribution
- ii. requests the value of that Infrastructure Contribution be offset against a Development Charges (an Infrastructure Offset), and/or
- iii. requests a refund for the value of that Infrastructure Contribution that exceeds the Development Charges (an Infrastructure Refund).

An applicant may lodge an application with the MEDQ for the following types of offset claims:

- i. Provisional Offset (section 3.4), or
- ii. Final Offset (section 3.5).

#### 3.2 Works Contribution - cost estimate

The value of a Works Contribution is established in Section 5.1. An Infrastructure Offset claim for a Works Contribution may include the following:

- i. the construction cost for the works
- ii. construction on-costs for the work which do not exceed a total of 15 per cent of the construction cost for the following:
  - a. detailed design for the work including but not limited to RPEQ certification, survey, geotechnical, architectural, environmental and landscape design
  - b. project management fees including but not limited to procurement and contract administration, and
  - c. portable long service leave payment for a construction contract for the work.
  - d. The payment of 2% of the total value of the construction works at the final offset assessment stage, to recover EDQ's administration costs in assessing offset applications and infrastructure planning for the PDA. The applicant is entitled to claim an offset of that 2% against the final offset project owner's costs.
- iii. for a provisional offset for a Works Contribution, the identified contingency percentage for the relevant infrastructure item within Section 5.1

An Infrastructure Offset claim for a Works Contribution may not include the cost of the following:

- i. master planning of the Work Contribution or for the development
- ii. carrying out temporary or sacrificial infrastructure works unless it is an agreed part of the Works Contribution, and it can be demonstrated that temporary or sacrificial works provide a more cost-effective solution than delivery of the ultimate design
- iii. relocation of utilities, unless specifically identified as a cost factor within the Infrastructure Planning Background Report (IPBR and constructed in the location required for the ultimate

- infrastructure alignment. Unidentified relocation of works may be considered trunk at the sole discretion of MEDQ
- iv. carrying out other infrastructure works which is not part of the agreed Works Contribution
- v. decommissioning, removal and rehabilitation of infrastructure identified in ii) and iii), unless it is an agreed part of the Works Contribution
- vi. additional costs for the Works Contribution that have not been previously agreed with EDQ
- vii. part of the Works Contribution provided by another party
- viii. the cost of GST to the extent that GST is payable, and an input tax Credit can be claimed for the work
- ix. a cost attributable directly or indirectly to the failure of an applicant or a person engaged by the applicant to perform and fulfil a relevant approval for the work
- x. a cost caused or contributed to by a negligent or willful act or omission by the applicant or a person engaged by the applicant
- xi. a cost of carrying out non-Trunk Infrastructure works which is only made necessary by the development and does not contribute to the function of the Works Contribution
- xii. a cost of carrying out Trunk Infrastructure works which relates to another infrastructure network
- xiii. the cost involved in a redesign, where that redesign is a result of failing by the applicant or a person engaged by the applicant
- xiv. a cost of carrying out infrastructure works in excess of the standard of service for the network of development infrastructure in the infrastructure plan, and
- xv. a cost of maintaining an infrastructure asset where required by a condition of approval, unless specifically identified as an inclusion within the IPBR.

#### 3.3 Land Contribution – cost estimate

The value of a Land Contribution is established in Section 5.1.

Where the cost is Section 5.1 cannot be applied, to determine the value of a Land Contribution, the MEDQ will attribute the Valuer-General's annual valuations (rate per m² basis) (in accordance with the Land Valuation Act 2010) which is current at the time the offset is to be granted.

The Value General's annual valuations will be used in circumstances where the lot which is affected by the Land Contribution requirement is vacant, under redevelopment or if there are structures on the land, the structures are deemed likely to be unaffected by the infrastructure project. If the provision of land is likely to affect existing structures, a valuation process will be undertaken for the site which may result in a different rate than the Valuer-General's annual valuation.

#### 3.4 Provisional offset claim

Once a PDA development approval is issued, or at a later time, (but prior to the provision of the Land Contribution or the commencement of the Works Contribution which constitute the contribution which is the subject of the offset request), an applicant may submit a provisional offset claim for MEDQ assessment and decision.

The MEDQ will require the applicant to provide all relevant information that will assist in deciding a

provisional offset claim. The applicant must comply with any request for further information from the MEDQ.

A provisional offset claim is required only where an applicant seeks to vary the scope, timing or cost of infrastructure land and works listed in Section 5.1.

In assessing the provisional offset claim the MEDQ shall:

- i. determine whether an offset will be given for the contribution against the Development Charges
- ii. for a Works Contribution, determine the Provisional Offset Value on the basis of the applicant's estimated cost of works pursuant to section 3.2
- iii. for a Land Contribution, determine the Provisional Offset Value to be offset against Development Charges with reference to the process outlined in section 3.3

Having decided the request, the MEDQ must give a notice to the applicant stating the following:

- i. whether a provisional offset will be given for the contribution
- ii. if a provisional offset is to be given:
  - a. the Provisional Offset Value for the Works Contribution, and/or
  - b. the Provisional Offset Value for the Land Contribution

A Provisional Offset Value has a currency period of 2 years from the date of decision.

The MEDQ will not accept and apply an approved provisional offset claim against Development Charges which are levied upon a PDA development approval. A Final Offset Value must be approved prior to an offset being applied to a Development Charge.

#### 3.5 Final offset claim

An applicant may submit a final offset claim for MEDQ assessment and decision at the following times:

- for a Works Contribution:
  - for a completed Works Contribution, when the works have been accepted as onmaintenance, or
  - b. for a partially completed Works Contribution, when the MEDQ has agreed to accept an uncompleted works bond for the contribution. However, an offset for a partially completed Works Contribution can only be for the value of the completed portion and not the uncompleted portion of the works.
- ii. for a Land Contribution, when the Infrastructure Contribution has been provided in accordance with the relevant PDA development approval.

In assessing the final offset claim the MEDQ shall:

- i. determine whether an offset will be given for the contribution against the Development Charges
- ii. determine the Final Offset Value which will be equal to:

- a. for a Works Contribution, the certified actual costs, consistent with the scope, location and inclusions of the identified DCOP item or an approved Provisional Offset Value;
- b. for a Land Contribution, the Final Offset Value for the land determined in accordance with Section 3.3.
- iii. determine the amount of the Final Offset Value that is applicable to the Development Charges (the Infrastructure Offset), and the amount of any Unused Infrastructure Offset.

Having decided the request, the MEDQ must give a notice to the applicant stating the following:

- i. whether a final offset will be given for the contribution
- ii. if a final offset is to be given:
  - a. the Final Offset Value for the Works Contribution,
  - b. the Final Offset Value for the Land Contribution, or
- iii. Where an applicant's offset claim has not been accepted, the MEDQ will provide written notice of reasons for rejecting the applicant's request.

#### 3.6 Using an offset

The offset cannot exceed the Development Charge for that development approval.

Where the offset available for a development approval (the original development approval) exceeds the Development Charges for that approval, the excess amount (the Unused Infrastructure Offset) may be applied to reduce a Development Charge for any future PDA development approval provided the future development approval:

- is for land located in the Bowen Hills PDA; and
- is issued to the applicant for the original development approval.

However, this clause 3.6 does not apply where a refund for the Unused Infrastructure Offset has been given in accordance with clause 3.7 below.

#### 3.7 Infrastructure Refunds

A refund (Infrastructure Refund) may apply where a notice has been issued by the MEDQ stating the amount of an Unused Infrastructure Offset in accordance with section 3.5 and the stated amount (or part thereof) remains unused.

An applicant may submit a request to the MEDQ for a refund. The request must contain the following information for each Infrastructure Contribution the subject of the proposed refund:

- i. that the Infrastructure Contribution has been lawfully completed
- ii. that the applicant seeks a refund of the Unused Infrastructure Offset, and
- iii. the value of the Unused Infrastructure Offset.

The MEDQ may require the applicant to provide any further information that will assist in deciding a request for a refund.

The applicant must comply with any request for further information from the MEDQ.

#### 3.8 Entitlement to an Infrastructure Refund

Any refund is to accord with the following terms, unless otherwise agreed with the MEDQ:

- i. the Infrastructure Refund is not to exceed the value of the Unused Infrastructure Offset
- ii. the Infrastructure Refund will only be made available when sufficient Development Charges have been collected by the MEDQ for the infrastructure item which is the subject of the Infrastructure Refund, and
- iii. the Infrastructure Refund may be made over a series of payments.

# 3.9 Determining a request for an Infrastructure Refund

Having decided the request, the MEDQ must give a notice to the applicant stating the following:

- i. whether an Infrastructure Refund is available or not
- ii. if an Infrastructure Refund is not available, the reason, or

if an Infrastructure Refund is available, the value of the refund, including indexation and details of the timing for payment of the refund.

# 4. Indexation

# 4.1 Indexation of Development Charges, Trunk Infrastructure estimated costs and Unused Infrastructure Offsets

Development Charges, Trunk Infrastructure estimated costs and Unused Infrastructure Offsets will be subject to indexation. Indexation is applicable on 1 July each year. Indexation rates are calculated in accordance with the following formula:

$$=\frac{x}{y}-1$$

#### Where:

- x is the 3-yearly PPI average index value for March in the current calendar year.
- Y is the 3-yearly PPI average index value for the March which is three years prior to the March in the current calendar year.

The 3-yearly PPI average has the meaning given to it by the *Planning Act 2016*. A PPI calculation spreadsheet is available on the Queensland Government's planning website.

# 5. Trunk Infrastructure plans

#### 5.1 Schedules of works

The schedule of works<sup>7</sup> outlines future trunk land and works which are required to service the projected development within the PDA.

Table 6 - Schedule of future Trunk Infrastructure works - Water supply

DCOP ID	Map ref	Infrastructure type	Infrastructure description	Pipe diameter (mm)	Pipe length (m)	Estimated timing	Land cost	Total works cost <sup>1</sup>	Estimated cost <sup>2</sup>
W1	3	Water Main	Campbell Street augmentation	250	286	2018 - 2021	\$ 0	\$201,533	\$201,533
W2	3	Water Main	Skyring Terrace/Montpellier Road augmentation	250	390	2026 - 2031	\$0	\$306,774	\$306,774
W3	3	Water Main	Jordan Terrace augmentation	250	280	2026 - 2031	\$ 0	\$220,248	\$220,248

#### Notes:

Table 7 - Schedule of future Trunk Infrastructure works - Sewerage

DCOP ID	Map ref	Infrastructure type	Infrastructure description	Pipe diameter (mm)	Pipe length (m)	Estimated timing	Land cost	Total works cost <sup>1</sup>	Estimated cost <sup>2</sup>
S1	4	Gravity Main	Major sewer by-pass	1350	727	2018 - 2021	\$ 0	\$9,108,774	\$9,108,774
S2	4	Gravity Main	Brookes Street	315	120	2018 - 2021	\$ 0	\$1,143,983	\$1,143,983
<b>S</b> 3	4	Gravity Main	St. Pauls Terrace	315	93	2018 - 2021	\$ 0	\$1,041,601	\$1,041,601
S4	4	Gravity Main	Markwell Street (a)	315	96	2018 - 2021	\$ 0	\$1,068,539	\$1,068,539

#### Notes:

- 1 The total works cost is the sum of the following: construction cost, construction on costs and construction contingency.
- 2 The estimated cost is the sum of the following: land cost and total works cost. This is expressed in current cost terms as at the base date (FY 2016/17).
- 3 Project S1 Major Sewer Bypass The total works cost above is only that proportion to be levied on the Bowen Hills PDA through the DCOP.

<sup>1 –</sup> The total works cost is the sum of the following: construction cost, construction on costs and construction contingency.

<sup>2 –</sup> The estimated cost is the sum of the following: land cost and total works cost. This is expressed in current cost terms as at the base date (FY 2016/17).

<sup>&</sup>lt;sup>7</sup>The Schedule of Works may be updated from time to time as information regarding infrastructure upgrades which are required to service the PDA is reviewed and/or becomes available.

Table 8 - Schedule of future Trunk Infrastructure works - Transport

DCOP ID	Map ref	Infrastructure type	Infrastructure description	Estimated timing	Land cost <sup>1</sup>	Total works	Estimated cost <sup>3</sup>
RD01	5	Arterial – widening, active transport improvements and street improvements and including  - upgrades to Abbotsford Road/Edmondstone Road intersection (I01)	Abbotsford Road (North)	2018 - 2021	\$946,297	\$925,972	\$1,872,269
RD02	5	Suburban - street improvements including: - upgrades to Mayne Road/Hamilton Place/Campbell Street intersection (I02) - alterations to Campbell Street/Abbotsford Road intersection (I03)	Campbell Street (East)	2018 - 2021	\$943,497	\$3,116,669	\$4,064,729
RD03	5	District - active transport improvements and street improvements including: - upgrades to the Thompson Street/ Edmonstone Road intersection (I04)	Edmonstone Road	2018 - 2021	\$236,223	\$997,237	\$1,233,460
RD04	5	Arterial – widening for new intersection	King Street/Street Pauls Terrace and St Pauls/ Constance Street	2018 - 2021	\$0	\$11,103,364	\$11,103,364
RD06	5	Suburban – street improvements	Gregory Terrace	2018 - 2021	\$0	\$1,139,896	\$1,139,896
RD07	5	Arterial – street improvements	St Pauls Terrace	2018 - 2021	\$0	\$157,882	\$157,882
RD09	5	Arterial - widening and street improvements including: - a new intersection at Hudd Street/Abbotsford Road (I05)	Abbotsford Road (South)	2026 - 2031	\$1,220,674	\$2,918,972	\$4,139,646
RD10	5	Suburban – widening, active transport improvements and street improvements including: - alterations to Gregory Terrace/Brookes Street intersection (I06)	Brookes Street	2026 - 2031	\$411,823	\$731,720	\$1,143,543
RD11	5	Suburban - street improvements	Brookes Street	2026 - 2031	\$0	\$566,221	\$566,221
RD12	5	Suburban – active transport improvements and street improvements	Hamilton Place	2026 - 2031	\$48,957	\$711,700	\$760,657

DCOP ID	Map ref	Infrastructure type	Infrastructure description	Estimated timing	Land cost <sup>1</sup>	Total works cost <sup>2</sup>	Estimated cost <sup>3</sup>
RD13	5	Suburban - widening, active transport improvements and street improvements including: - a vehicle and pedestrian bridge spanning the railway corridor; - intersection upgrade at Mayne Road/Hudd Street and Tufton Street. (107)	Hudd Street	2026 - 2031	\$2,109,499	\$11,135,002	\$13,244,501
RD14	5	Suburban – widening, active transport improvements and street improvements	Mayne Road	2026 - 2031	\$346,930	\$1,406,023	\$1,752,953
RD15	5	Suburban – extension of street, active transport improvements and street improvements	Tufton Street	2026 - 2031	\$7,668,790	\$3,141,368	\$10,810,158
RD16	5	Suburban – widening, active transport improvements and street improvements including:  - upgrades to O'Connell Street/Brookes Street/Hamilton Place intersection (I08);  - upgrades to Tufton Street/O'Connell Terrace intersection (I09);  - signal alterations at Lanham Street/O'Connell Terrace (I10);  - new bridge over rail for active transport connection on the southern side of the road.	O'Connell Terrace	2026 - 2031	\$782,426	\$3,768,468	\$4,550,894

#### Notes:

- 1 Land for verge widenings has been excluded as verge widenings to meet minimum standards are not Trunk Infrastructure works. The total works cost is the sum of the following: construction cost, construction on costs and construction contingency.
- 2 The estimated cost is the sum of the following: land cost and total works cost. This is expressed in current cost terms as at the base date (FY 2022/23).

Table 9 - Schedule of future Trunk Infrastructure works - Parks and community facilities

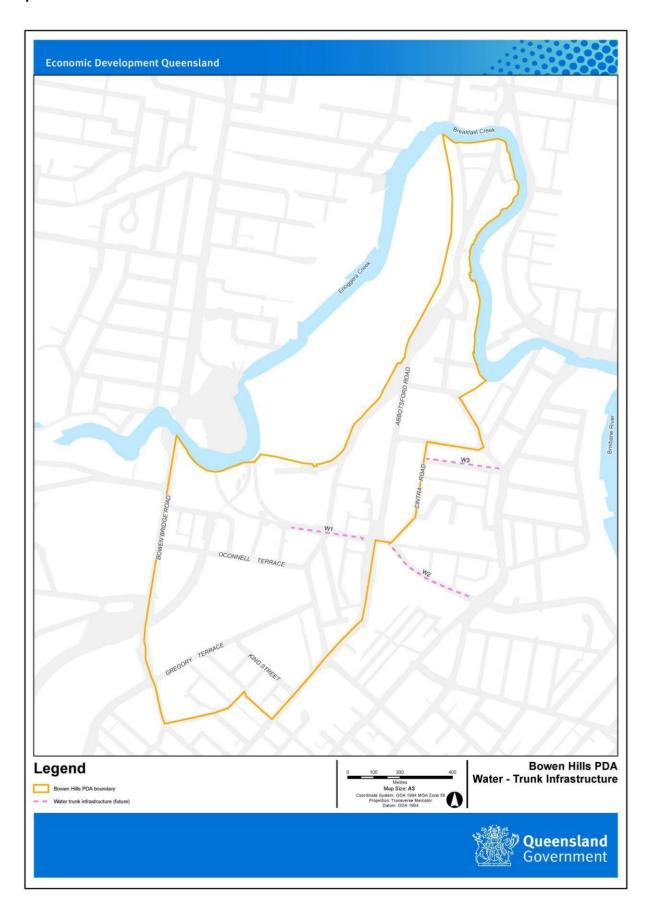
DCOP ID	Map ref	Infrastructure type	Infrastructure description	Estimated timing	Land cost	Total works cost <sup>1</sup>	Estimated cost <sup>2</sup>
P1	6	Park (Local) - embellishments	Alexandria Park	2018 - 2021	\$0	\$2,987,663	\$2,987,663
P2	6	Park (Local) – embellishments – playground	Jeays Street Park	2021 - 2026	\$0	\$107,525	\$107,525
P3	6	Park (Local) – embellishment - Outdoor fitness node	Perry Park	2021 - 2026	\$0	\$118,910	\$118,910
P4	6	Park (Local) – embellishment - Landscaping, seating and path connection	Hurworth Street Park	2021 - 2026	\$0	\$518,650	\$518,650
P5	6	Park (Local) - new park and embellishments	Mayne Road Park	2026 - 2031	\$2,660,000	\$740,025	\$3,400,025
C1	N/A	Community Facility - library	200m from Bowen Hills rail station - Branch Library (1000 m2 of GFA)	2026 - 2031	\$0	\$3,383,875	\$3,383,875

#### Notes:

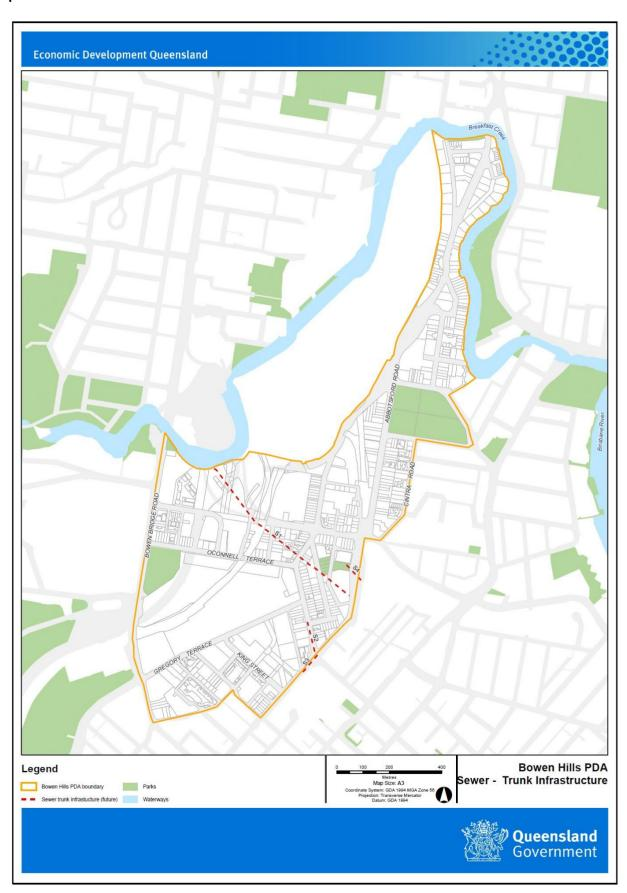
- 1 The total works cost is the sum of the following: construction cost, construction on costs and construction contingency.
- 2 The estimated cost is the sum of the following: land cost and total works cost. This is expressed in current cost terms as at the base date (FY 2022/23).

# 5.2 Trunk Infrastructure maps

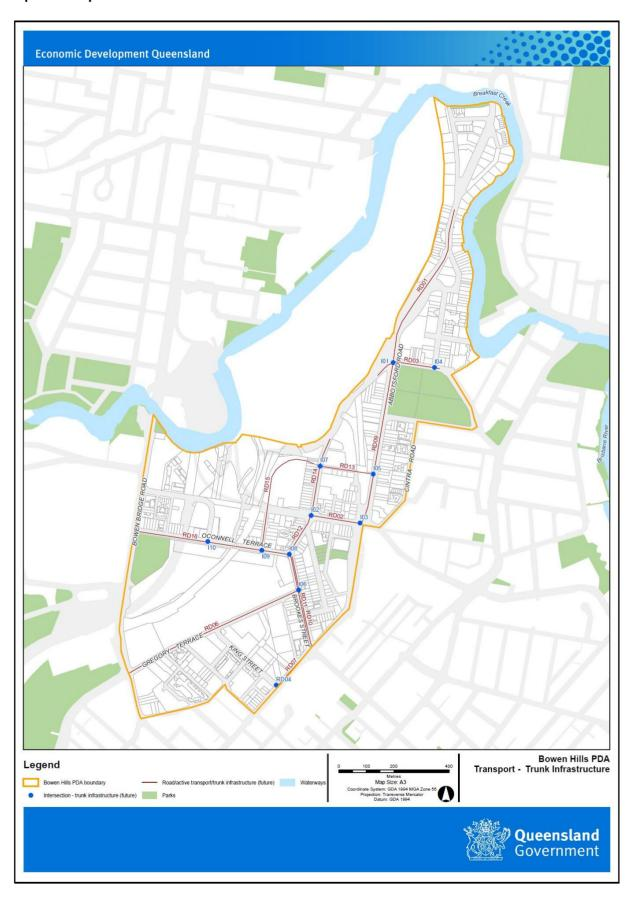
Map 3: Water - Trunk Infrastructure



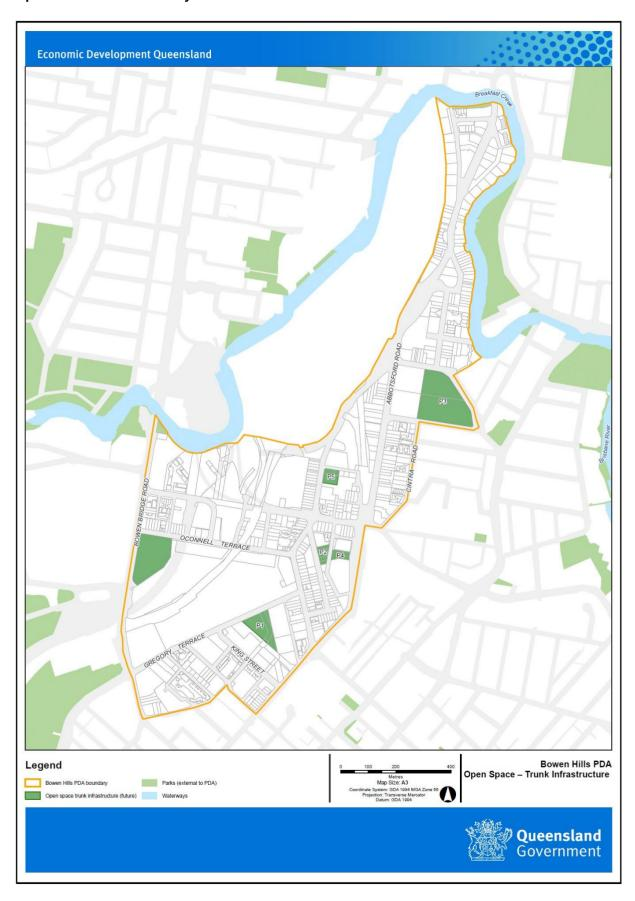
Map 4: Sewer - Trunk Infrastructure



Map 5: Transport - Trunk infrastructure



Map 6: Parks and community facilities - Trunk Infrastructure



# 6. Definitions and charges categories

Unless otherwise expressly stated, a term used in this DCOP has the meaning given to it by:

- a) Table 10 of this DCOP
- b) if not defined in this DCOP, the Act
- c) if not defined in the Act, the Bowen Hills PDA Development Scheme
- d) if not defined in any of the above documents, the *Planning Act 2016*, or the *South-East Queensland Water (Distribution and Retail Restructuring Act) 2009*.

#### Table 10 - Defined terms

Column 1	Column 2				
Term	Definition				
Act	means the Economic Development Act 2012.				
Credit	means the monetary amount used in the calculation of the Development Charge, which is determined in accordance with section 3.4.				
Development Charge	means the monetary amount of the charge for development in the PDA or PDA-associated development calculated in accordance with section 3.				
Existing Lawful Use	means an existing use which is lawful and already taking place on premises.				
Final Offset Value	means the offset value for a Land Contribution issued by notice from MEDQ to an applicant in accordance with section 3.5.				
Infrastructure Contribution	means a Land Contribution or Works Contribution.				
Infrastructure Offset	means an offset for an Infrastructure Contribution referred to in section 3.				
Infrastructure Refund	means a refund for an Infrastructure Contribution referred to in section 3.				
Land Contribution	means an Infrastructure Contribution that is land referred to in section 3.3.				
Management Lot	means a lot that is:				
	a) intended for a use or purpose that will not result in additional impacts on infrastructure networks for example, an easement lot; or				
	b) intended for further subdivision.				
MEDQ	means the Minister for Economic Development Queensland as defined in the ED Act.				
Provisional Offset	means the offset value for an Infrastructure Contribution stated in a notice from MEDQ to an applicant in accordance with section 3.4.				
Trunk Infrastructure	means infrastructure which the MEDQ has identified in section 5.				
Unused Infrastructure Offset	means an Infrastructure Offset, or the portion of an Infrastructure Offset, that has not been used to offset Development Charges				
Works Contribution	means an Infrastructure Contribution which is works				
Valuer-General's Annual Valuation	land valuations for all rateable properties provided by the Valuer-General in accordance with the Land Valuation Act 2010.				



Economic Development Queensland GPO BOX 2202 Brisbane QLD 4002

Telephone us: 13 OGOV Email us: edq@asaiigp.qld.gov.au



